

NRA National Roads Conference 2014

NRA Policy on Provision of Service Areas

Matt Foy & Kevin Brady

Thursday 16th October





Agenda

- Introduction
- NRA Service Areas
- Policy Context
- Needs Analysis
- Consultation Process
- NRA Service Area Policy





Introduction : What is a Service Area?

• Two types of Service Area (NRA TA 70/14):

- Type 1 Service Area (Full Service Area)
- Type 2 Service Area (Rest Area)
- On-Line and Off-Line facilities





Introduction : On-Line Service Area – Type 1




Security Fencing Car Forecourt Car parking Coach parking Garda Enforcement Area ADR parking HGV Forecourt Electric car charging Air and Water Children's Play Area Picnic Area

Amenity Building: Travel and Tourist Toilet Areas Showers Baby Changing Wi-Fi Restaurant Convenience Shop






Introduction : Off-Line Service Area







Introduction : On-Line Service Area - Type 2 (Rest Area)







Introduction: Why do we need a Policy?

- Rest
 - Fatigue 1 in 10 have fallen asleep while driving, commercial vehicle drivers twice as likely to do so RSA.
 - 15 20% of all accidents are fatigue related.
- Access to fuel and food
- Workplace for HGV drivers
- Secure parking



NRA Service Areas

- Tranche 1 (two sided)
 - Lusk
 - Castlebellingham
 - Enfield

Tranche 2 (one sided)

- Kilcullen
- Athlone
- Gorey





Policy Context - European

• Trans-European Transport Networks (TEN-T)

- Responsibility on Member States
- Rest areas approx every 100km on the Core Network
- In line with the needs of society

• Driving Time & Rest Periods

• Sets breaks times and rest periods for drivers

Road Infrastructure Safety Management

- Rest areas to be included in safety appraisal
- Intelligent Transport Systems
 - Information on safe and secure parking





Policy Context - National

Road Safety Strategy

- Fatigue may account for 15-20% of all road traffic collisions
- 5 new Service Areas by 2020
- Spatial Planning and National Roads Guidelines
 - On-line Motorway Service Areas
 - Off-line Motorway Service Areas at National Road Junctions
 - Roadside Service Facilities at Non-Motorway National Roads and Junctions







Policy Context - Scope

• Spatial Planning and National Roads Guidelines

- Remain in place
- Provides National policy

• NRA Service Area Policy (August 2014)

- Sets the NRA's policy
- Indentifies the need for Service Areas
- Includes locations & types
- Provides clarity to National guidelines





Needs Analysis

- Motorway & Dual-Carriageway network
- Priority Core network
- 100 km maximum spacing
- Not to be destinations
- Full Service Area v Rest Area
- Recognise existing facilities







Consultation Process

- Key Stakeholders
 - Industry Bodies
 - Departments/Agencies
 - Developers

Public Consultation

- Published Draft Policy May 2014
- Submissions received
- Significant changes made to policy based on submissions





Consultation Process – Key Themes of Responses

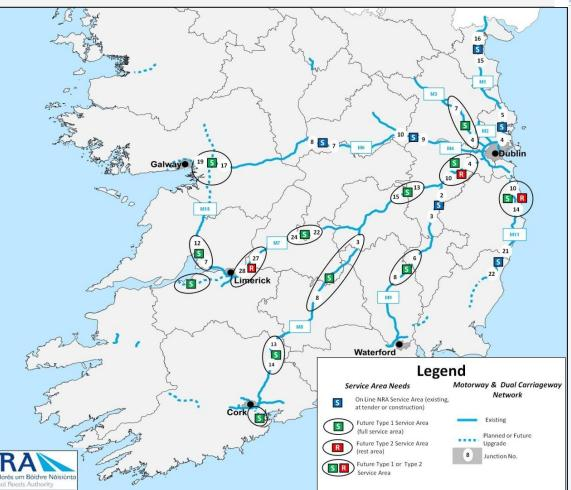
- Clarity
- Scope public/private sector
- Impact on Towns & Villages 'Destinations'
- Spacing between Service Areas
- Proliferation
- Prioritisation
- Standards





Locations

- 19 Locations
- Public & Private
- On-Line & Off-Line
- Full & Rest Areas







Locations


Category	Num	Locations	
NDA Turno 1 Compileo Avenas		Lusk (M1)	Castlebellingham (M1)
NRA Type 1 Service Areas Delivered / construction / tender	6	Enfield (M4)	Athlone (M6)
		Kilcullen (M9)	Gorey (M11)
		Clonee-Blundelstown (M3)	M6/M17/M18 Rathmorrisey
Future NRA Type 1 Service Areas	5	Sixmilebridge-Ennis (M18)	Ringaskiddy (N28)
		Foynes vicinity (N21/N69)	
Future Type 1 or Type 2 Service Areas			
To be decided as part of road upgrade planning	2	Rathcoole-Naas North (M7)	Delgany-Cullenmore (M11)
	13		
Off-Line Service Areas	2		
Currently meeting the needs of road users	2	Mayfield (M7)	Moneygall (M7)
Off-Line Facilities			
Existing / with planning with potential to meet	2	Birdhill-Castletroy (M7)	Ballacolla-Cashel (M8)
the needs of road users			
Future Off-Line Facilities			
Potential developments	2	Mitchelstown-Fermoy (M8)	Carlow South-Kilkenny (M9)
	6		





Service Area Policy

- Published August 2014
- Integral part of major roads
- Approx every 100 km
- Inclusion of Rest Areas
- Mixture of public and private
- Avoids proliferation



Clarity for developers and planning authorities
 www.nra.ie/policy-publications/service-areas

