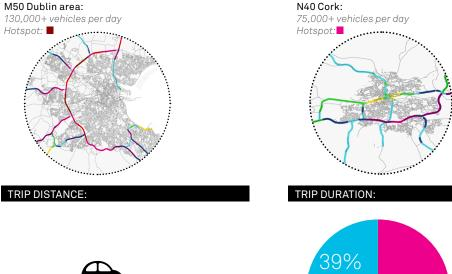


## TRANSPORT INFRASTRUCTURE IRELAND

# NATIONAL ROAD NETWORK INDICATORS 2014

## **KEY TRENDS** A: KEY TREND SUMMARY



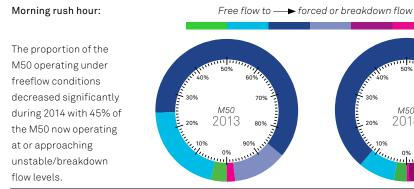


0–10km 10km +

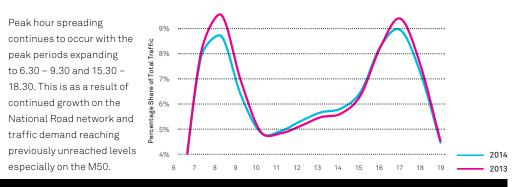
61%

# greater equal to 15 than 15 minutes 61%

### M50 LEVEL OF SERVICE:



### CHANGES IN PEAK HOUR SPREAD M50:



Total fatal collisions on the National Roads (2010-2014):

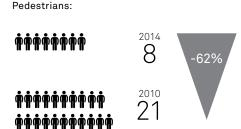
70%

80%

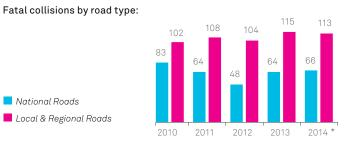
0%



39%







66 83 64 64 48

M50

2014

80%

Transport Infrastructure Ireland National Road Network Indicators 2014

Fatal collisions 2014: Garda Pulse data (not verified by RSA)\*

# B: NEWS + UPDATES

## Establishment of TII

In August 2015, the National Roads Authority (NRA) and the Railway Procurement Agency (RPA) were merged to become Transport Infrastructure Ireland (TII).

To find out more about TII visit www.tii.ie

## National Transport Model (NTpM)

Since its release in 2013 the NTpM is updated annually using data from the Traffic Monitoring Units. Documentation regarding the National Transport Model can be located on the TII website at www.tii.ie/ tii-library/strategic-planning/

### Traffic Monitoring Units

TII now have over 370 traffic monitoring units around the country which will be used to monitor traffic patterns and will be used to plan future interventions. See website: www.nratrafficdata.ie

### Motorway Service Helpline

A Motorway Service Helpline has been set-up to assist roads users in difficulty on a Motorway. All calls are directed through the Motorway Traffic Control Centre (MTCC) and the number is:



0818-715-100 or; operator@nraits.ie

Further information and live traffic updates are available on www.tiitraffic.ie

# CONTENTS

INTRODUCTION	P5
1. ROAD NETWORK	<b>P6</b>
2. ECONOMIC	P16
3. ROAD CONDITION	P17
4. SAFETY	P21
5. ACCESSIBILITY + ENVIRONMENT	P23

# INTRODUCTION

Transport Infrastructure Ireland's mission is to deliver transport infrastructure and services that contribute to the quality of life of the people of Ireland and support the country's economic growth


For this purpose, TII has overall responsibility not only for the planning and supervision of the construction and maintenance works on these roads, but also for ensuring the efficient use and safe operation of the National Road network.

Efficient use of the National Road network provides benefits to road passenger and road freight users in the form of shorter journey times, reduced congestion and reductions in the cost of operating vehicles. Society as a whole benefits from increased economic productivity, reduced energy consumption and a better environment.

If the National Road network is operated to a high standard, then road users will enjoy safe journeys with short and predictable journey times. Transport Infrastructure Ireland considers it important to monitor the performance and use of the National Road network and to share this information with the public.

This publication sets out some key indicators of performance and usage of the National Roads network.

# ONE: ROAD NETWORK

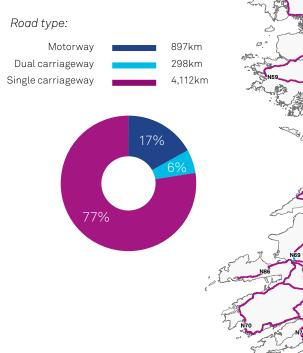


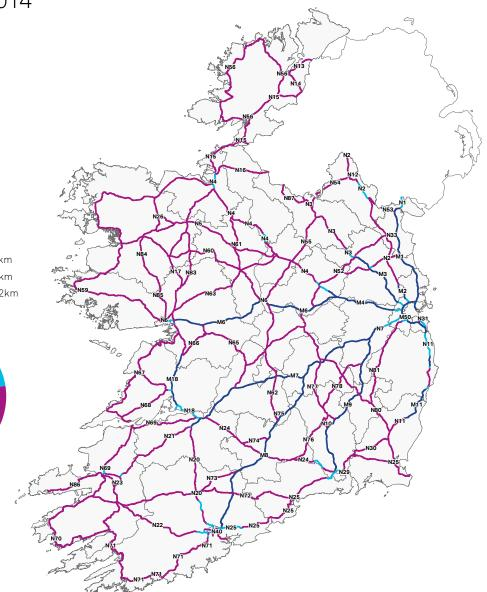
# A: LENGTH OF NATIONAL ROAD NETWORK Length of National Road network by road type 2014

## There are in excess of 5,300 kilometres of National Road network in Ireland.

The National Road network is comprised of 897 kilometres of motorway, 298km of dual carriageway, and 4,112km of single carriageway.

The actual length of the National Road network fluctuates year on year due to road reclassification, realignments to existing National Roads new roads, opening and analysis/updating of data in the TII Roads Database. For example, the opening of the N5 Ballaghaderreen Bypass (September 2014) and the N7 Newlands Cross Flyover (November 2014).



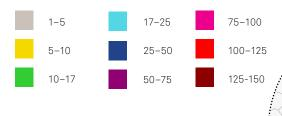


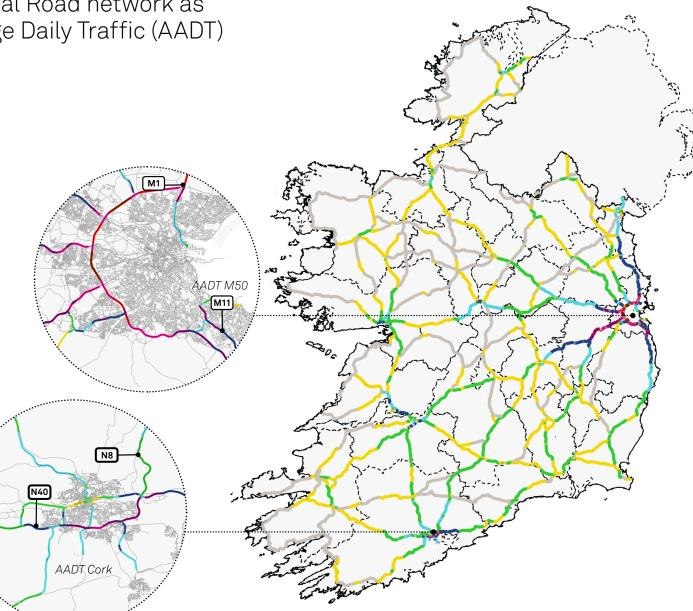
## **B1: LEVEL OF USAGE OF THE ROAD NETWORK** Level of usage of the National Road network as measured by Annual Average Daily Traffic (AADT)

The growth in traffic on the National Road network continues to be observed in tandem with the recovery in the economy

In particular, the level of usage of the M50 in Dublin and the N40 in Cork, as measured by Annual Average Daily Traffic (AADT) flows, continues to rise as employment opportunities improve in the regions served by these strategic links.

### AADT (thousands per day)



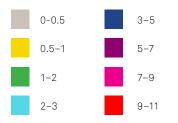


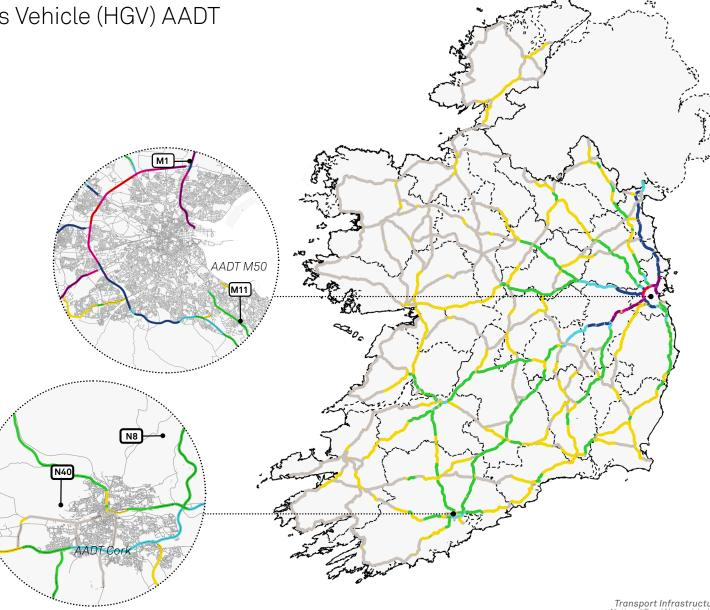
# **B2: FREIGHT MOVEMENTS ON THE NATIONAL ROAD NETWORK**

Level of usage of the National Road network by freight vehicles as measured by Heavy Goods Vehicle (HGV) AADT

The level of usage of the National Road network by freight vehicles, as measured by Heavy Goods Vehicles (HGV) AADT, continues to experience growth particularly in economic centres near major ports.

HGV AADT (thousands per day)



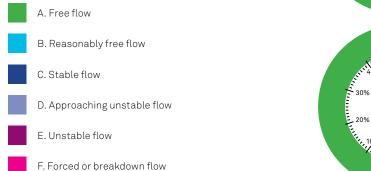


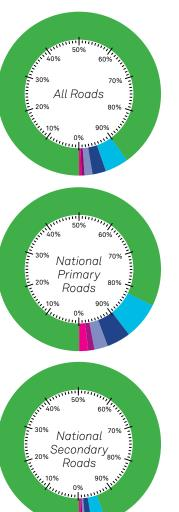
Source: TII National Transport Model, 2014

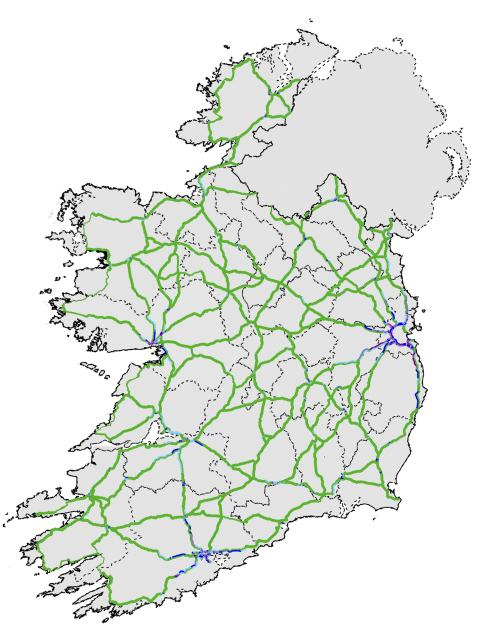
## **C1: LEVEL OF SERVICE:** MORNING RUSH-HOUR, NATIONAL ROADS Proportion of the National Roads network operating under each level of service condition

The level of service (LOS) provided by roads may be assessed using recognised international standards. LOS is a quality measure describing operational conditions within a traffic stream. Following the substantial investment in National Roads over the last decade, most route sections are operating to the highest standard of service. However, for certain roads such as the M50, further interventions such as demand management are required to ensure that higher levels of service are achieved.

For further information see: Transport Research and Information Note: A Study of Lane Capacity, online at www.tii.ie/tii-library/ strategic-planning



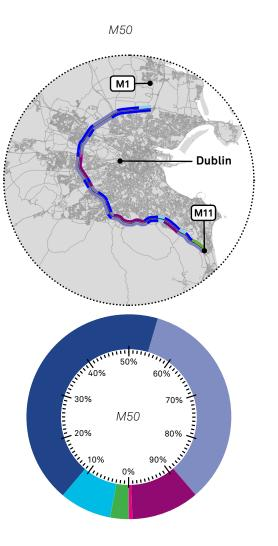


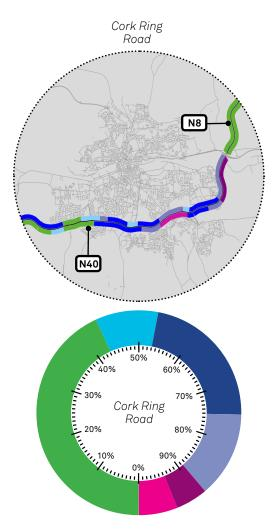


## **C2: LEVEL OF SERVICE** M50 AND N40 Proportion of the M50 and Cork Ring Road operating under each level of service condition

The level of service on the M50 in Dublin and Cork Ring Road is presented opposite. The proportion of the M50 operating at free or stable flow has decreased significantly as traffic increases in line with improved economic performance.





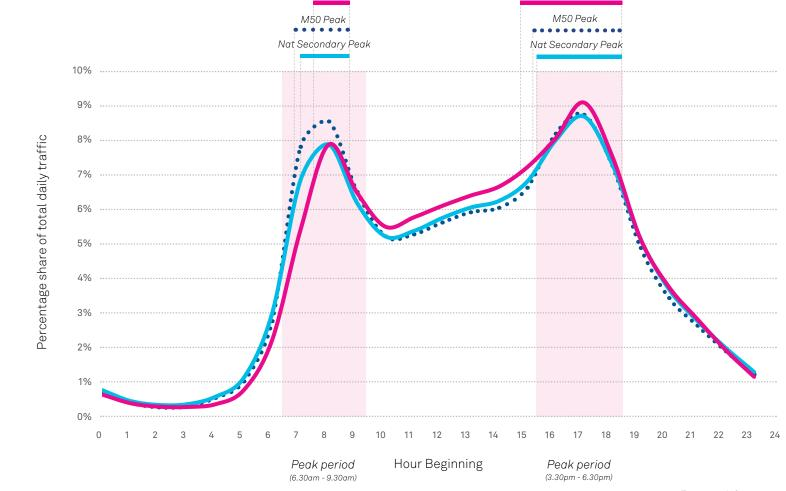


# D: ROADS USAGE OVER THE DAY

Profile of the usage of the road network by time of day

The majority of roads are more heavily used in the morning and evening peaks.

In the morning, the peak period lasts between 6.30am and 9.30am whilst in in the evening, the peak covers the period between 3:30pm and 6:30pm. Peak traffic hours have a level of traffic some 30% to 50% above off-peak levels. The M50 is the most used road in the country with daily weekday traffic of over 125,000 along its busiest sections. The peaks on the M50 are more prolonged than other roads with significant traffic flows being maintained during off-peak periods.



Nat Primary Peak

Nat Primary Peak

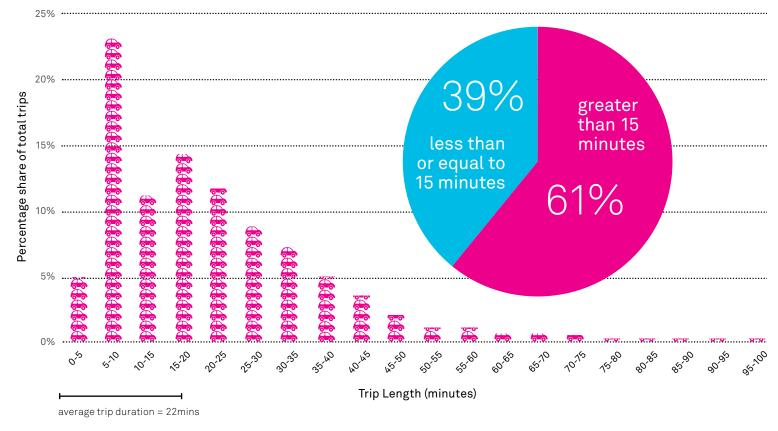
National Primary
National Secondary
Peak period

M50 Motorway

ONE | ROAD NETWORK

# **E: TRIP DURATION** NATIONAL ROADS AND REGIONAL ROADS - AM PEAK Profile of the trips made on the National and Regional Roads network by their duration

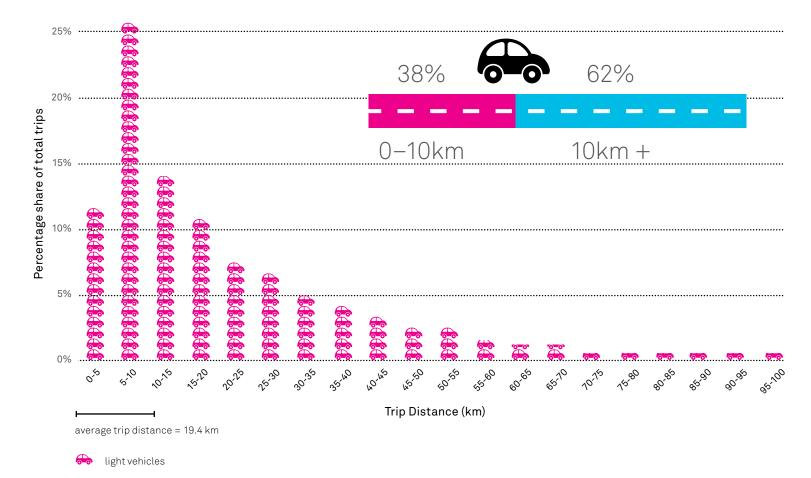
Across the road network, a significant portion of trips that people make are of short duration. In total, 39% of trips are of 15 minutes duration or less.



🖶 light vehicles

# F: TRIP DISTANCE NATIONAL AND REGIONAL ROADS - AM PEAK Profile of the trips made on the National and Regional Roads network by their distance

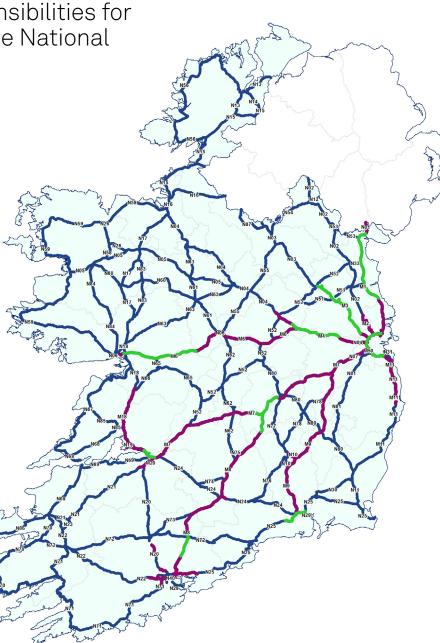
Across the road network, a significant portion of trips that people make are short distance. In total, just over 50% of trips on the National and Regional road network are 15 kilometres or less.



## **G: NETWORK MANAGEMENT** Overview of the responsibilities for the Management of the National Road network

The management of the National Road network is assigned to a number of bodies with the majority share of National Primary and National Secondary roads being managed by Local Authorities. Motorways are managed under the Motorway Maintenance and Renewal Contracts (MMaRCs) or by PPP Concession companies in the case of the tolled motorways. TII manages the maintenance of 2,296 bridges, which includes all bridges on national roads other than on PPP roads.

> Routes managed by: MMaRC PPP Local Authority



Key facts:



demountable

snow ploughs

Our winter service

fleet consists of:

50,500 tonnes of salt were used on National Road Network in 2014

327 -



### 7,611 100 All emergency calls received by Motorway Traffic Control Centre including SOS phones







**360** salt spreaders

SOS phones in the country t

weather stations in operation on the National Road Network



# TWO: ECONOMIC


The economic indicators presented in this report are unlikely to alter significantly year on year and have been omitted from this report.

Please see the 2013 National Roads Indicators Report for the latest information.

The report is available at

http://www.tii.ie/tii-library/strategic-planning/

# THREE: ROAD CONDITION

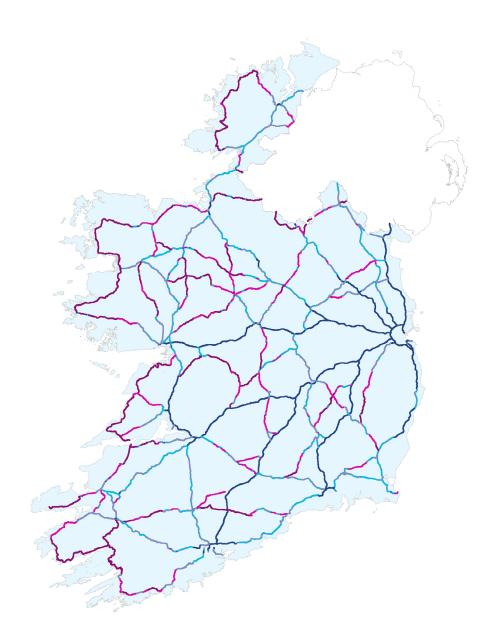


#### THREE | ROAD CONDITION

## A: PAVEMENT MAINTENANCE Overview of the status of the road pavement across the national road network by subnetwork type

The National Road network consists of over 5,400 kilometres of road pavements. The pavements are predominately made of layers of flexible materials designed to support traffic volumes/loads over their design lifespan of between 0 and 40 years. Owing to the diversity that exists across network pavements a series of 5 Subnetwork types has been defined, to assist in the ongoing management of the network. These Subnetworks are defined in terms of their characteristics, e.g type of pavement construction, pavement age, and traffic volumes carried.

Subnetwork C		Classification
0	Motorways + dual carriageways	High speed, high volumes pavement, made up of Motorway and Dual Car- riageway sections of the network. Much of this subnetwork is less than 10 years old.
1	Engineered pavement	Significant geometric and pavement design has taken place in the construction and/or rehabilitation of the pavement sections. Typically carry reasonably large volumes of traffic, and are identified by presence of hard shoulders adjacent to the carriageway.
2	Legacy pavement – high traffic	Legacy subnetwork, typically constructed without formal geometric or pavement design. Typically carries traffic volumes less than 10,000 AADT.
3	Legacy pavement – low traffic)	Legacy subnetwork, typically constructed without formal geometric or pavement design. Typically carries traffic volumes less than 5000 AADT.
4	Legacy pavement – very low traffic	Legacy subnetwork, typically constructed without formal geometric or pavement design. Typically carries traffic volumes less than 2000 AADT.



18

# **B: CURRENT STATUS OF THE** ROAD PAVEMENT CONDITION

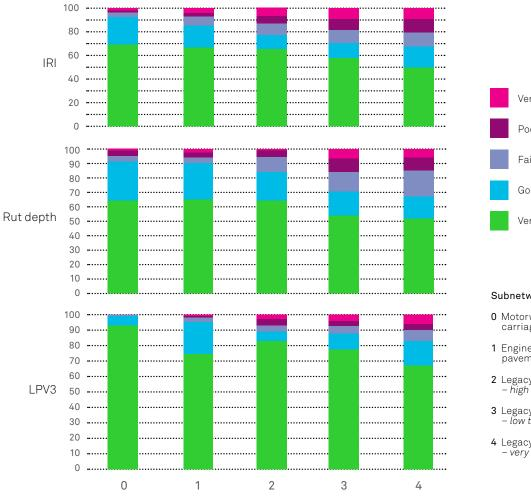
Overview of the condition of the road pavement across the National Road network by some key indicators

TII collects data on the pavement condition across the entire pavement network annually, using high speed machine survey vehicles. This data is used to select sites for treatment under the Pavement and Minor Improvements programme. As part of the annual survey of road pavement condition, data on a number of key indicator parameters are collected, including:

- IRI (International Roughness Index) which measures the response of vehicle to the pavement surface conditions
- Rut Depth which measures the level of rutting/deformation on the pavement caused by heavy traffic
- LPV3 (Longitudinal Profile Variance) which measures the level of bumps, potholes, sags etc in the pavement

In 2014, it was identified in relation to roads belonging to motorway/dual carriageway that:

- 69% of the network had very good IRI;
- 64% of the network had very good Rut Depth
- 92% had very good LPV3 levels



Subnetwork type





- 0 Motorway and dual carriageways
- 1 Engineered pavement
- 2 Legacy pavement – high traffic
- 3 Legacy pavement - low traffic
- 4 Legacy pavement - very low traffic

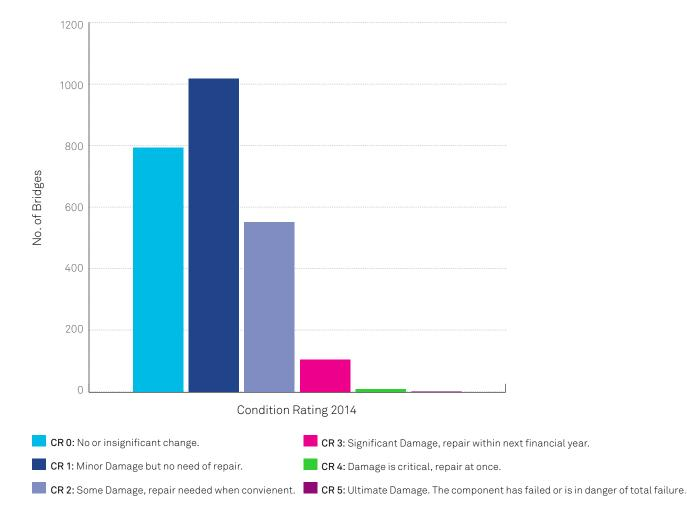
# C: NATIONAL ROAD BRIDGE STRUCTURES

Overview of the quantum and condition of bridge structures on the National Road network

Bridges are key elements of the National Road system and maintenance and rehabilitation of bridges is a key part of the TII's asset management strategy.

The National Road network includes approximately 3,000 bridge structures of which 421 are on roads provided by public private partnerships.

Bridges are inspected on a regular cycle. Bridge components which are allocated a condition rating of 0 or 1 do not require repair work, whereas those assigned a rating of 2 or higher are scheduled for future repair.



Transport Infrastructure Ireland National Road Network Indicators 2014

# FOUR: SAFETY

# A: FATAL COLLISIONS NATIONALLY Trends in fatal collisions nationally

by road type and collision type\*



Trends in the distribution of fatal collisions by the type of road on which they occur, show that an increasing proportion of fatal collisions are occurring on non-National Roads.

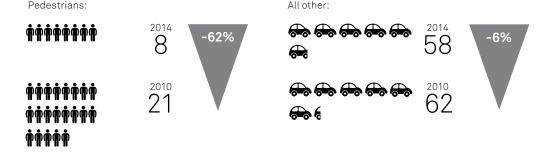
The number of annual pedestrian related fatal collisions has been relatively volatile, as is expected due to the small numbers of such incidents overall.

### Distribution of fatal collisions by road type (National & non-national):



The number of fatal collisions on the National Road network in Ireland has declined since 2010 and in the past number of years has remained reasonably consistent despite annual increases in traffic volumes. Provisional data available for 2014 show that fatal collisions are down 20% compared to 2010 when traffic volumes would have been significantly lower.

### Recent trends in total fatal collisions on National Roads:



Fatal collisions 2014: Garda Pulse data (not verified by RSA)\*

# FIVE: ACCESSIBILITY + ENVIRONMENT

The indicators pertaining to accessibility and environment presented in this report are unlikely to alter significantly year on year and have been omitted from this report.

Please see the 2013 National Roads Indicators Report for the latest information.

The report is available at http://www.tii.ie/tii-library/strategic-planning/



## Transport Infrastructure Ireland

Parkgate Business Centre Parkgate Street, Dublin 8 D08 DK10 **T:** +353 1 6463600 **W:** www.tii.ie

Editorial and statistics: susie.crawford@aecom.com/liam.o'brien@aecom.com Document updated by: tiffany.mcclure@aecom.com/alastair.henderson@aecom.com @TII 2016